### BEFORE THE ILLINOIS POLLUTION CONTROL BOARD

High Tower Farms	)	
(Property Identification Number	)	PCB 18-
02-02-200-011)	)	(Tax Certification)
	NOTICE	

Steve Santarelli Illinois Department of Revenue 101 West Jefferson Post Office Box 19033 Springfield, Illinois 62794

Don Brown, Clerk Illinois Pollution Control Board James R. Thompson Center 100 West Randolph Street, Stuite 11-500 Chicago, Illinois 60601

High Tower Farms Attn: McLane Steidinger 3085 E 1000 N Road Gridley, Illinois 61744

PLEASE TAKE NOTICE that I have today filed with the Office of the Clerk of the Pollution
Control Board the <u>APPEARANCE</u> and <u>RECOMMENDATION OF THE ILLINOIS</u>

ENVIRONMENTAL PROTECTION AGENCY, a copy of which is herewith served upon you.

ILLINOIS ENVIRONMENTAL PROTECTION AGENCY

Roberto M. Durango Assistant Counsel

Division of Legal Counsel

DATED: December 20, 2017

Illinois Environmental Protection Agency 1021 North Grand Avenue East Post Office Box 19276 Springfield, Illinois 62794-9276 (217) 782-5544

THIS FILING IS SUBMITTED ON RECYCLED PAPER

### BEFORE THE ILLINOIS POLLUTION CONTROL BOARD

High Tower Farms	)	
(Property Identification Number	)	PCB 18-
02-02-200-011)	)	(Tax Certification)
	Y.	27.00

### **APPEARANCE**

The undersigned, as one of its attorneys, hereby enters an <u>APPEARANCE</u> on behalf of Respondent, Illinois Environmental Protection Agency.

ILLINOIS ENVIRONMENTAL PROTECTION AGENCY

Roberto M. Durango Assistant Counsel

Division of Legal Counsel

DATED: December 20, 2017

Illinois Environmental Protection Agency 1021 North Grand Avenue East Post Office Box 19276 Springfield, Illinois 62794-9276 (217) 782-5544

### BEFORE THE ILLINOIS POLLUTION CONTROL BOARD

High Tower Farms	)	
(Property Identification Number	)	PCB 18-
02-02-200-011)	)	(Tax Certification)
	)	
	1	

## RECOMMENDATION OF THE ILLINOIS ENVIRONMENTAL PROTECTION AGENCY

The Illinois Environmental Protection Agency (Illinois EPA) hereby files its Recommendation pursuant to Section 125.204(a) of the regulations of the Illinois Pollution Control Board (the Board), 35 Ill. Adm. Code 125.204(a).

- On June 7, 2017, the Illinois EPA received a request from High Tower Farms (log number TC-138220, Exhibit A) for an Illinois EPA recommendation regarding the tax certification of water pollution control facilities pursuant to Section 125.204(a) of the Board's regulations, 35 Ill. Adm. Code 125.204(a).
- 2. The facility's address is: High Tower Farms
  31788 N 2280 E Road
  Gridley, IL 61744
- 3. The proposed water pollution control facilities in this request are located at Section 2, T26N, R3E of the 3rd P.M. in McLean County, at the above street address and consist of the following:

Livestock waste management facilities consisting of: a concrete pit (approximately 50 ft. x 150 ft. x 12 ft. deep) and the concrete slotted floors over the pit.

- These livestock waste management facilities are used to collect, transport and/or store livestock wastes prior to cropland application, and are further described in Exhibit A.
- 5. Section 11-10 of the Property Tax Code, 35 ILCS 200/11-10 (2014), and Section 125.200(a)(1) of the Board's regulations, 35 Ill. Adm. Code 125.200(a)(1), define pollution control facilities as:

[A]ny system, method, construction, device or appliance appurtenant thereto or any portion of any building or equipment, that is designed, constructed, installed or operated for the primary purpose of: eliminating, preventing, or reducing air or water pollution, as the terms air pollution and water pollution are defined in the Act; or treating, pretreating, modifying or disposing of any potential solid, liquid or gaseous pollutant which if released without treatment, pretreatment, modification or disposal might be harmful, detrimental or offensive to human, plant or animal life, or to property.

- 6. If it is found that the claimed facility or relevant portion thereof is a pollution control facility as defined in Section 125.200(a)(1) of the Board's regulations, 35 Ill. Adm. Code 125.200(a)(1), the Board has the authority to enter a finding and issue a certificate to that effect, pursuant to Section 11-20 of the Property Tax Code, 35 ILCS 200/11-20 (2014) and Section 125.216 of the Board's regulations, 35 Ill. Adm. Code 125.216.
- Pursuant to Section 125.204(a) of the Board's regulations, 35 Ill. Adm. Code
   125.204(a), if the Illinois EPA receives a tax certification application it must file a recommendation on the application with the Board.
- 8. Based on the information in the application and the purpose of the facilities, it is the Illinois EPA's engineering judgment that the described facilities may be considered pollution control facilities, with the primary purpose of eliminating,

preventing, or reducing water pollution, or as otherwise provided in Section 125.200(a)(1) of the Board's regulations, 35 Ill. Adm. Code 125.200(a)(1), and are eligible for tax certification from the Board.

WHEREFORE, the Illinois EPA recommends that the Board issue the requested tax certification.

ILLINOIS ENVIRONMENTAL PROTECTION AGENCY

By:

Roberto M. Durango

Assistant Counsel

Division of Legal Counsel

Dated: December 20, 2017 Illinois Environmental Protection Agency 1021 North Grand Ave. E. P.O. Box 19276 Springfield, Illinois 62794-9276 (217) 782-5544 Electronic Filing: Received, Clerk's Office 12/20/2017 \* \* PCB 2018-050 \* \*

ILLINOIS ENVIRONMENTAL PROTECTION AGENCY

1021 NORTH GRAND AVENUE EAST, P.O. BOX 19276, SPRINGFIELD, ILLINOIS 62794-9276 • (217) 782-3397

BRUCE RAUNER, GOVERNOR

ALEC MESSINA, DIRECTOR

### Memorandum

EXHIBIT

To:

Charles Gunnarson, Division of Legal Counsel

From

Al Keller, Manager, Permit Section

Date:

December 4, 2017

Re:

High Tower Farms

Attn: McLane Steidinger 3085 E 1000 N Road Gridley, IL 61744

Recommendation of Tax Certification

Log # TC-138220

Property ID # 02-02-200-011

The Bureau of Water received a request on June 7, 2017 from High Tower Farms for an Illinois EPA recommendation regarding the tax certification of water pollution control facilities pursuant to 35 Ill. Adm. Code 125,204. We offer the following recommendation.

The water pollution control facilities in this request include the following:

High Tower Farms 31788 N 2280 E Road Gridley, IL 61744

Section 2, T26N, R3E of the 3rd PM in McLean County

Livestock waste management facilities consist of a concrete pit (approximately 50 ft. x 150 ft. x 12 ft. deep), and concrete slotted floors over the pit. These livestock waste management facilities are used to collect, transport, and/or store livestock waste prior to cropland application.

These facilities are further described in the enclosed applications and supporting documents.

Based on the information included in this submittal, it is our engineering judgment that the above proposed facilities may be considered "Pollution Control Facilities" under 35 IAC 125.200(a), with the primary purpose of eliminating, preventing, or reducing water pollution, or as otherwise provided in this section, and therefore eligible for tax certification from the Illinois Pollution Control Board. The Bureau of Water therefore recommends that the Board issue the requested tax certification for these facilities.

If you have any questions regarding the above, please contact Jenny Larsen at 217/782-0610,

SAK:JML:Tax Certs\Livestock\TC-138220.docx

cc:

Tax Cert File

Watershed Unit Tax Certification Review Shee	Watershed	Unit Tax	Certification	Review	Shee
--	-----------	----------	---------------	--------	------

Project Name: High Tower Farms	Location: Gridley, IL
Reviewer: Jenny Larsen	Date: 8/4/2017
Log number: TC-138185	Type: Agchem X Livestock
Applicant:	A ENGLIGER
McLane Steidinger	Contact: McLane Steidinger
3085 E 1000 N Road	and the same of th
Gridley, IL 61744	Phone: (815)867-7673
Facility:	Property ID: 02-02-200-011
31788 N 2280 E Road	
Gridley, IL 61744	County: McLean
Legal Description:	Signature: McLane Steidinger
S: 2 T: 26N R: 3E PM: 3 <sup>rd</sup>	
	Title: Partner/Owner
Wastes: X Livestock waste is applied to	
Other:	pillage is recycled through the facility and/or land applied.
U other	
Physical Description of Pollution Control De	evíces:
This facility includes and concrete manusc	a cit mana viin 50 ft v 150 ft v 13 ft d / - ft d
	pit measuring 50 ft. x 150 ft. x 12 ft. deep (refer to
	uments) and concrete slotted floors above the pits (refer to w diagram of manure was submitted by email on 8/3/2017.
	the roof structure from their application on 7/14/2017 (see
attached statement from McLane).	
The primary purpose for these structures	is to contain livestock waste thereby preventing
contaminated water runoff. Recommend	ed Action: Permit the above mentioned structures.

### ILLINOIS ENVIRONMENTAL PROTECTION AGENCY

1021 NORTH GRAND AVENUE EAST, P.O. BOX 19276, SPRINGFIELD, ILLINOIS 62794-9276 • (217) 782-3397

BRUCE RAUNER, GOVERNOR

ALEC MESSINA, DIRECTOR

October 11, 2017

High Tower Farms Attn: McLane Steidinger 3085 E 1000 N Road Gridley, IL 61744

RE: High Tower Farms - Tax Certification Application Log No. TC-138220

Dear McLane Steidinger:

We have received your tax certification application for the High Tower Farms facility in Gridley, Illinois. The following items are being requested in order to continue with the application process:

 Please submit a statement indicating the property identification number of the facility where the pollution control structures are located.

If you have any questions please contact Jenny Larsen at (217)782-0610.

Sincerely,

Jenny Larsen, P.E.


Illinois Environmental Protection Agency

my Larse

Bureau of Water Permit Section

(217)785-3438

Cc: Records Unit



BOW/WPC/PERMIT SECTION





### ILLINOIS ENVIRONMENTAL PROTECTION AGENCY

1021 NORTH GRAND AVENUE EAST, P.O. BOX 19276, SPRINGFIELD, ILLINOIS 62794-9276 • (217) 782-3397

BRUCE RAUNER, GOVERNOR

ALEC MESSINA, DIRECTOR

October 11, 2017

High Tower Farms Attn: McLane Steidinger 3085 E 1000 N Road Gridley, IL 61744

RE: High Tower Farms - Tax Certification Application Log No. TC-138220

Dear McLane Steidinger:

We have received your tax certification application for the High Tower Farms facility in Gridley, Illinois. The following items are being requested in order to continue with the application process:

1. Please submit a statement indicating the property identification number of the facility where the pollution control structures are located.

If you have any questions please contact Jenny Larsen at (217)782-0610.

Sincerely,

Jenny Larsen, P.E.

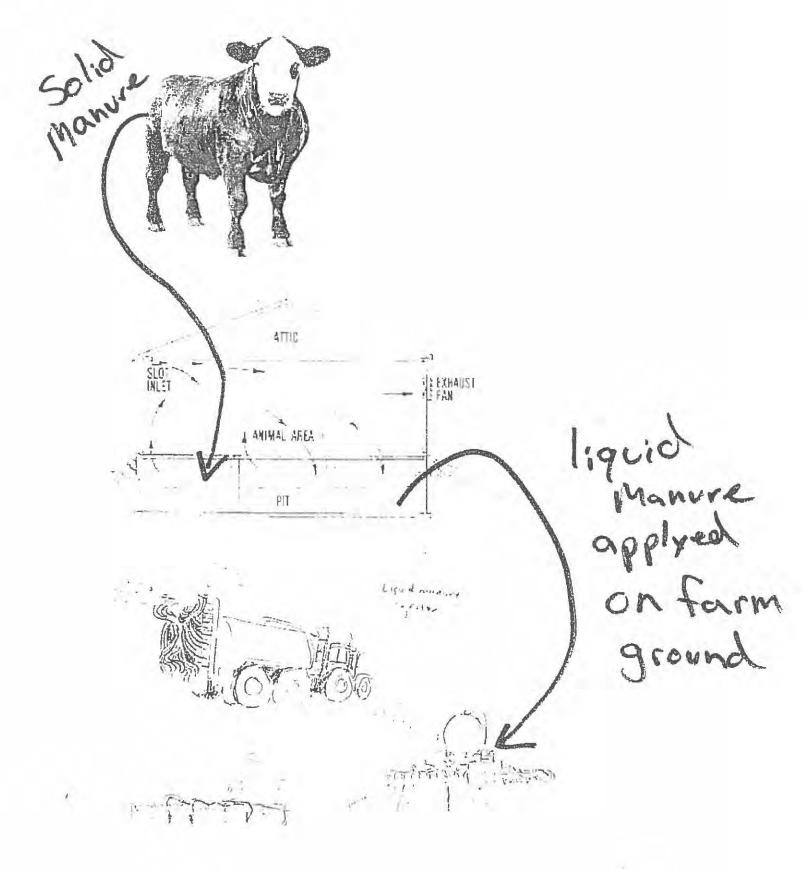
Ulinois Environmental Protection Agency


Bureau of Water

Permit Section

(217)785-3438

Cc: Records Unit






The manure process starts when it leaves the steer and it is enters the manure storage pit through the slated floor.



It is stored in a 50X150 12' tall concrete pit until it is pumped out through a drag line system and knife injected into crop land at regulated rate.



I and withdrawing the roof structure from the application as part of the manure system.

Hightower farms Mclane Steidinger 3085 e 1000 n rd Gridley, IL 61744 815-867-7673 07-14-17 Electronic Filing: Received, Clerk's Office 12/20/2017 \* \* PCB 2018-050 \* \* Illinois State Geological Survey Public Land Survey System (PLSS) ... http://isgs.illin

http://isgs.illinois.edu/PLSS

Home . Data . Public Land Survey System (PLSS)

### Public Land Survey System (PLSS)

Instructions: This web page will allow you to enter an Illinois address and determine its legal description to the section level-of-detail. The Public Land Survey System (PLSS) is used in legal descriptions and employs a grid system described in terms of numbered townships, ranges, and sections. Please follow the instructions below. Note: If the Google Maps application below is not displayed, make sure to enable Javascript on your Internet browser.

- 1. Enter your address in the box below and click "Search Address." Address location is provided by Google geolocation service.
- 2. Please check that location is accurate. If not, see step 4.
- 3. An Information window will appear listing the County, Township, Range, and Section for the marker location. Also listed is the Principal Meridian from which that area was surveyed, USGS 7.5-minute Quadrangle name, Civil Township or Precinct name, and Latitude/Longitude coordinates.
- 4. If you would like to move the marker due to an incorrect geolocation, first close the information window by clicking on the "X" in the top right corner, then drag the marker to a new location. A new information window will appear with the new location information

	- 32 - 3						
McLean	Twp. 26N	Ang.	Sec.	Mer. Quad 3 Flanagen South			
		JE			1		
Twp./	Precinct:		Gridl	ey Township			
Lat:	40.7515	390	Long:	88 9337630			
ld Geodetic	System of 19	84 (WGS84)	)				
Fication s	nears 200 fee	enta recio	in the Dia	Lie will coming seprengences	i Opi		
				1.7			
				1.			
						Legend	
							unties
						co	unties waships
						Co.	

### ISGS PLSS Data Explanation

The data set within the Google Maps viewer contains Illinois Public Land Survey System (PLSS) boundaries

The data were digitized in the late 1960s, early 1970s, and in 1984-85 from 7.5 and 15-minute USGS topographic quadrangles. Errors in the location of a given feature are dependent on the accuracy of the original maps and on the accuracy of digitizing. Estimates are that features have an average locational

# Electronic Filing: Received, Clerk's Office 12/20/2017 \* \* PCB 2018-0563-2-2-0 Illinois Environmental Protection Agency

FOR AGENCY USE ONLY

Date Rec'd:

1021 North Grand Avenue East • P.O. Box 19276 • Springfield • Illinois • 62794-9276 • (217) 782-3397

# Application for Certification (Property Tax Treatment) Pollution Control Facility

File Number:

Facility Type (check or	ne): O Air	O Water	Certification Number:		Date:
This form is to be used for	or any applications n	cation for certification	n of property tax treatr or each control facility	ment for a pollution control facil claimed. Do not mix types (air	ity for air or water from the and water). Where both air and
If attachments are neede	d, record the	em consecutively or	n an index sheet,		Wade In
You may complete this	form online	e, save a copy loca	ally, print, sign and s	submit it to:	JUN 07 2017
Illinois EPA Attention: Ray E. Pi Division of Air Pollut 1021 North Grand A Springfield, IL 6279	ion Control venue Eas		Atter Divis 1021	is EPA ation: Al Keller, Permit Secti aion of Water Pollution Contr North Grand Avenue East, ngfield, IL 62794-9276	ol SPERMIT SECTION
I. Applicant Infor	mation:	N. ANTON			
Company Name:	-H	ish Towa	r Farms	5	
Person Authorized to Receive Certification	Mela	ne Strid	incu for	rson to Contact r Additional Details Mc	lane
Street Address:	3085		1 5	reet Address:	
City:	Grid	ley	State: TL Cit	y:	State:
Zip:	6174		315-867-7673 Zip	):	Phone: 805-867-7673
Email Address:	Mster	285@gmai	.com En	nail Address:	
II. Facility Informa	ation:	quorter	tion Z		
II. Facility Information: Quality Location: Quality	arter Section	on: NF of For	wnship: Gridley	Range: R-2-3	-E
	nicipality:			Township:	
Note: A plat map local			located outside of r		
Address: 31788				_ City: Gridley	
State: IL Zip Code:	61749	County:	Mclean	Book Number:	
Property Index Number					
Note: The Property Inc taxation purposes.	dex Numbe	er is the numerical	reference used to i	dentify a parcel of real proper	erty for assessment and
Manufacturing Opera Nature of Operations			ation:		
Manure	pit	and slot	ted floor	under confined	animals
Permit Information:					
WPC Construction Pe	rmit Numb	ier.		Date Issued:	
NPDES Permit Numb	er:			Date Issued:	Exp. Date:
APC Construction Pe	rmit Numbe	er:		Date Issued:	
APC Operating Permi	t Number:			Date Issued:	Exp. Date:
Note: Submit copies of	f all releva	nt permits issued	by local pollution co	ontrol agencies. (e.g. MSD (	Construction Permit)
12-0222 volunta	ry and no pe	enalties will result from	the failure to provide the	CS 5/4(b)(2012). Disclosure of this information. However, the absence could result in denial of your applie	ce of the

Manufacturing Process Information:

Please provide information on the manufacturing process and materials on which pollution control facility is used, including each major piece of equipment associated with the pollution control facility (or low sulfur dioxide emission coal fueled device). Description of the Process:

12 foot deep Manure pit with slotted floor built with rebar & concrete desinged to collect and hold liquid manure up to 12

Materials Used in the Process:

Concrete + rebar

Pollution Control Facility Information:

Please provide a narrative description of the pollution control facility (or low sulfur dioxide emission coal fueled device), and an explanation of why its primary purpose is to eliminate, prevent or reduce pollution. State the type of control facility, as well as a narrative description and a process flow diagram describing the pollution control facility. Include an average analysis of the influent and effluent of the control facility stating the collection efficiency, if applicable.

Describe the Pollution Control Facility (or Low Sulfur Dioxide Emission Coal Fueled Device):

The facility holds 360 head of Steers with a roof to shed rain water. It Is food concrete pit with slatted floor holds up to 673,000 gallons of liquid manure enough for 12 months. Then it is removed using a ding line system to applyed at a recomended rate on crop ground.

Describe the Primary Purpose of the Pollution Control Facility (or Low Sulfur Dioxide Emission Coal Fueled Device):

to collect and hold liquid cathe manure and prevent rain water from entering pit area and prevent run off

Identify the statute or regulation (federal or state), or local ordinance, if any, requiring the installation of the subject pollution control facility (or low sulfur dioxide emission coal fueled device).

Nature of Contaminants or Pollutants:


List air contaminants or water pollution substances released as effluents to the manufacturing processes. Also list the final disposal of any contaminants removed from the manufacturing processes.


	Material Retained, Captured or Recovered			
Contaminant or Pollutant	Description	Disposal or Use		
Liquid Manure	Cattle Manure	applyed at a reconcolal rate		


Note: Contaminant or pollutant means that which is removed from the process by the pollution control facility.


Point(s) of Waste Water Discharge:	
dentify the location of the discharge to the receiving stream nclude water-carried wastes from air pollution control faciliti	. This will typically refer to a source of water pollution but can ies.
Plans and Specifications Attached Ves O No	
Submit Drawings, which clearly show: (a) Point(s) of discharge to receiving stream; and (b) Sewers and process piping to and from the control facility	ry.
Are contaminants (or residues) collected by the control	facility? Yes O No
Note: If the collected contaminants are disposed of other the dollars reclaimed by the sale or reuse of the collected subst	an as wastes, state the disposition of the materials, and the value cances. State the cost of reclamation and related expense.
Project Status:	
Date Installation Completed: 9-1-14	
Provide the date the pollution control facility was first placed	into service and operated. If not, explain.
Status of installation on date of application:	
	ne Illinois Property Tax Code, as amended, and to the best of my
knowledge is true and correct.	
Any person who knowingly makes a false, fictitious, or Illinois EPA commits a Class 4 felony. A second or sul ILCS 5/44(h))	fraudulent material statement, orally or in writing, to the bsequent offense after conviction is a Class 3 felony. (415
Molene - Steidinger	Partner/owner
Mclane Steidinger Printed Name:	Title:
For incorporated entities, signature should be from an au	thorized corporate representative.
Mily Shell	Accessed to the second of the
Signature:	Date:
	DECEMBER 1
	LIN 07 2017 (m²


IEPA BOW/WPC/PERMIT SECTION We have a 50 × 150 × 12 deep liquid minute pit which holds up to 12 months of manure for cattle. In late fall we remove pump out lids and lover agitator pump to sture up manure. Then using a drag line system which we have out it is justed through a 8" hose to a tool bar and injected into ground at recommended rate between 4000-8000 gallon per acre.

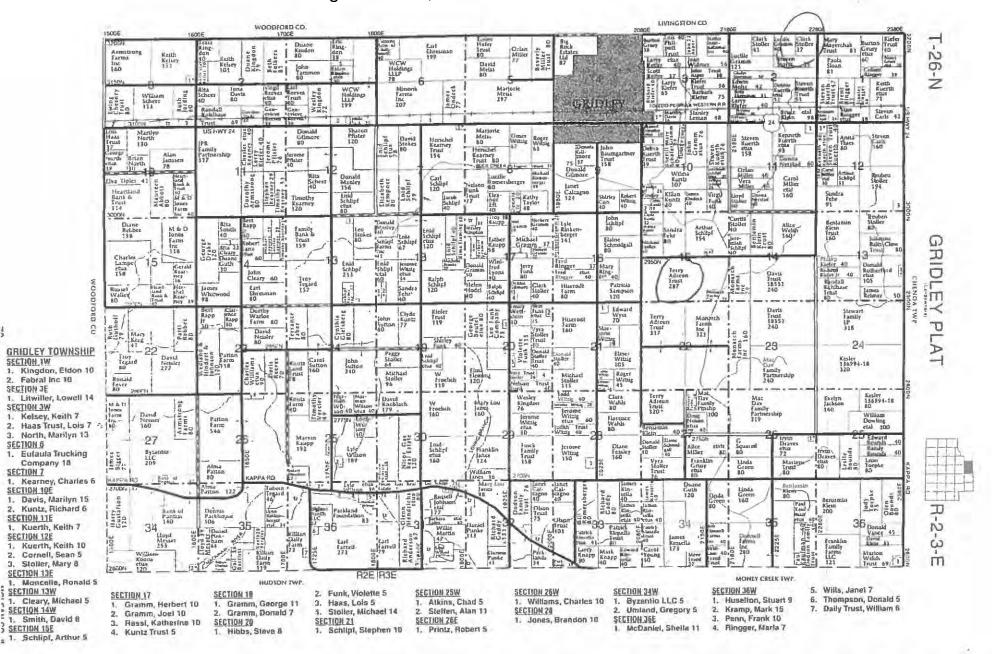












SECTION 1W

SECTION JE

SECTION DW

SECTION 6

SECTION 7

SECTION 10E

SECTION 11E


SECTION 12E

SECTION 13E

SECTION 13W

SECTION 14W

3 SECTION 15E



#### AFFIRM AND ATTEST OWNER'S STATEMENT

State of Illinois)

County of Midean

7765728500

The undersigned, Clark B. & Cynthla K. Stoller as trustees of the Clark B. Stoller Living Trust and the Cynthla K. Stoller Living Trust both dated September 16, 2011, duly attest, depose, affirm and say that if We arriver the owner(s) of the property and premises commonly known as finishing site and legally described as: SEE ATTACHED (the "Premises"); that the persons, firms, and/or corporations, with whom I have contracted for the furnishing of services, equipment, labor or materials in the construction or repair of improvements on the Premises; that, as of this date, all such work has been fully completed and accepted by me/us; that the general contractor and all other parties have in fact been paid those amounts shown below under contracts for improvements on said property; that, as of this date, if we have no knowledge of any lien or notice of any dain of lien by any subcontractor, laborer or materialman with respect to said Premises.

1	2	3	4	5	6	7
NAME AND ADDRESS	KIND OF WORK	AMOUNT OF CONTRACT	NET PREVIOUSLY PAID	AMOUNT THIS PAYMENT	BALANCE TO BECOME DUE	LIEN WAIVER OBTAINED
Glascock Equipment & Sales	Gates, etc.					
		\$16,688.80	\$16,688.80		\$0.00	yes.
FBI & Summit Buildings	Building					
		\$236,150.00	\$236,150.00	1	\$0,00	yes.
Weiser Concrete	concrete work				7.3	
		\$7,985.00	\$7,965.00		\$0.00	yes.
B&R Concrete	concrete work					
		\$204,680.00	\$204,680.00		\$0.00	yes.
Prairie Landworks	Dirt work					
		\$70,249.13	\$70,249.13		\$0.00	yes.
Gurtner Welding	welding of gales					
		\$30,904.00	\$30,904.00		\$0.00	yes.
Custom Precast	cattle slats					
	The second	\$72,555.38	\$72,555.38		\$0,00	yes.
Edelman Electric	electrical work					
		\$25,608.02	\$25,608.02		\$0.00	yes.
Kickapoo Dnilling Co	well drilling					
		\$12,915.63	\$12,915.63		\$0.00	yes,
Jobe Sales and Service	yard bunks					
and the second second second		\$5,546.89	\$5,546.89		\$0.00	yes.
TOTA	L	\$683,262.85	\$683,262.85	\$0.00	\$0.00	\$0.00
AMOUNT OF ORIGINAL CONTE	RACT	\$683,262.85	ADJUSTED TOTAL CON	TRACT	\$683,262.85	
EXTRAS TO CONTRACT		\$0.00	WORK COMPLETED TO	DATE	\$0.00	
TOTAL CONTRACT AND EXTR	AS	\$683,262.85	NET PREVIOUSLY PAID	The second second second second second	\$683,262.85	
CREDITS TO CONTRACT		\$0.00	NET AMOUNT OF THIS	PAYMENT	\$0.00	
ADJUSTED TOTAL CONTRACT		\$683,262.85	BALANCE TO BEGOME		\$0,00	

SIGNED

x Cynthe Stoller

Subscribed and swom to before me this 24 day of

120/10

Marian Back

# McLean County | Information for Parcel 02-02-200-011, Tax Year 2016 Payable 2017 Page 1 of 1 Electronic Filing: Received, Clerk's Office 12/20/2017 \*\* PCB 2018-050 \*\*



Property Tax Online Inquiry

### Information for Parcel 02-02-200-011, Tax Year 2016 Payable 2017

Property Information Tax Year Tax Code Images Sketches See 4 Township Neighborhood **Property Class** Land Use CC65-Commercial with Farm Tax Status Lot Size Net Taxable Value Tax Rate Total Tax Site Address Owner Name and Address Mailing Name and Address 317**9**3 H 2280 9457 40 GRIGLEY, IL 61744 STOLLER, CLAPK 17245 YIBOC EAST RO 10246 9 300 8457 31

Legal Description 580 00 26-38 NE 18

Disclaimers

Tela-stated 2017 (2017)

#### Payments.

Installment.	Date Due	Tax Billed*	Penalty Billed Co.	st BillediDra	inage Billed	Total Billed	Amount Paid	Total Unnaud
First C	6//21 2017			50 30	52 23	\$3.962.19	34 357 51	27.16
Second 0	0 ): _ : 1	\$6.962.04	27,7731	\$ 10	30 - T	5° 066 52	57 255 331	
Total		513,924.18	5104.43	50.00	50.00	\$14.028.61	\$14.028.61	50.00

Payment Detail

Installment	Receipt Number	Date Paid	Paid By	Amount
First	12011035312	106,06/2017	3721.89 3.484	88.33.13
Second	13315383386	9 28/27:7	STOLER TARK	£ 544 27
Total				\$14,028.6

The MoLean County Treasurer makes every effort to produce and debian the most current and accurate information posset of the information of the in

#### I Want To ...

Start a New Search Go to the Treasurer Website Go to the County Website Make Tax Payment Online GIS .Vabsite

#### View:

Appraisal Assessments Billing & Calle Con Exemptions Farmland Parcel Genealous Legal Description Related Names Sales History Site Addresses Tax Bill Taxing Bodies

Parcel GIS Information

#### Print:

Contant Rige Fi Regret

#### Shop:

Pay 71025 View latt

Daylor Company A cytti erenet

WEG 1.0

TO DOT

STATE OF ILLINOIS	)
COUNTY OF SANGAMON	)

### **CERTIFICATE OF SERVICE**

I, the undersigned attorney at law, hereby certify that I have served on the date of December 20, 2017, the attached <u>APPEARANCE</u> and <u>RECOMMENDATION OF THE ILLINOIS ENVIRONMENTAL</u>

<u>PROTECTION AGENCY</u>, upon the following persons by causing to be mailed a true copy thereof in an envelope duly addressed, bearing proper first class postage, and deposited in the United States mail in Springfield, Illinois:

[1" Class U.S. Mail]

Steve Santarelli Illinois Department of Revenue 101 West Jefferson P.O. Box 19033 Springfield, Illinois 62794 [1st Class U.S. Mail]

High Tower Farms Attn: McLane Steidinger 3085 E 1000 N Road Gridley, Illinois 61744

### [Electronic Filing]

Clerk Illinois Pollution Control Board James R. Thompson Center 100 West Randolph Street, Suite. 11-500 Chicago, Illinois 60601

#### ILLINOIS ENVIRONMENTAL PROTECTION AGENCY

/s/ Roberto M. Durango Assistant Counsel Division of Legal Counsel 1021 North Grand Avenue East P.O. Box 19276 Springfield, Illinois 62794-9276 217.782.5544 217.782.9143 (TDD)

THIS FILING IS SUBMITTED ON RECYCLED PAPER